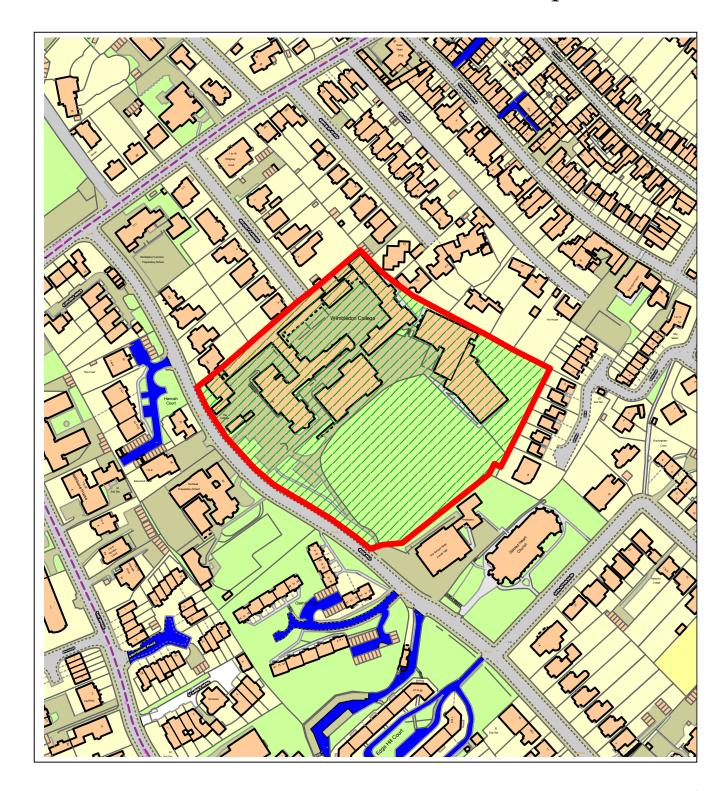
NORTHGATE SE GIS Print Template



This material has been reproduced from Ordnance Survey digital map data with the permission of the controller of Her Majesty's Stationery Office, © Crown Copyright.

DRG. NO. 010



It is the contractors responsibility to check design levels and sizes for compliance. Any discrepancies or errors to be identified to the design team.

KEY

Indicative Ownership Boundary

Site Boundary

New Synthetic Pitch Area

Produced on 06 April 2021 from the Ordnance Survey National Geographic Database and incorporating surveyed revision available at this date.


This map shows the area bounded by 523739 170208,523939 170208,523939 170408,523739 170408,523739 170208

Crown copyright 2021. Supplied by copla ltd trading as UKPlanningMaps.com a licensed Ordnance Survey partner (100054135).

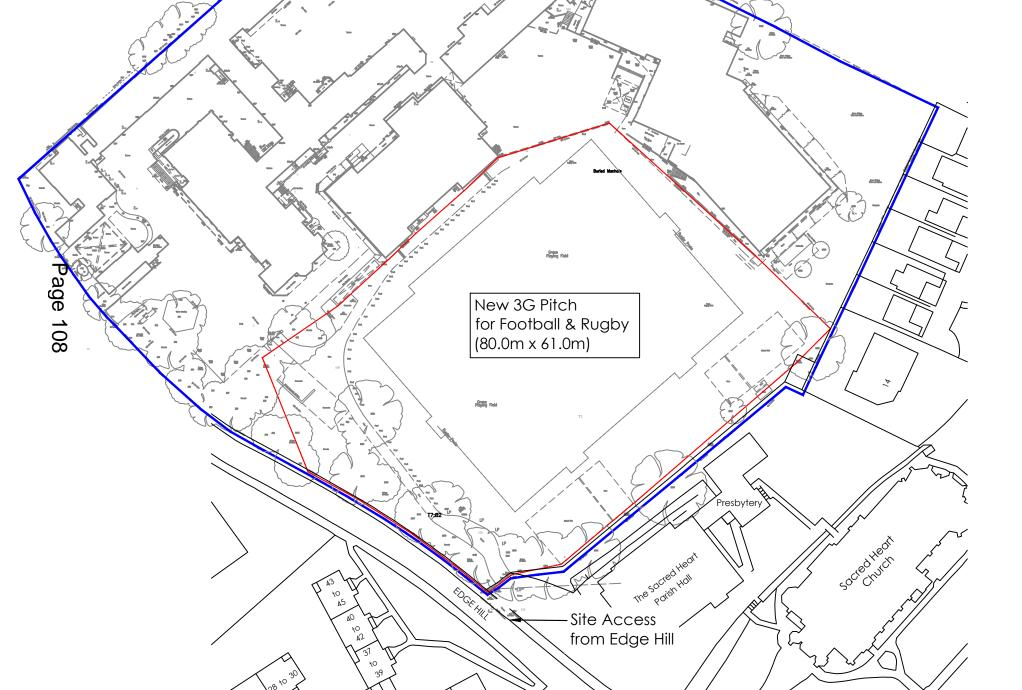
DETAILS BY DATE CHECKED

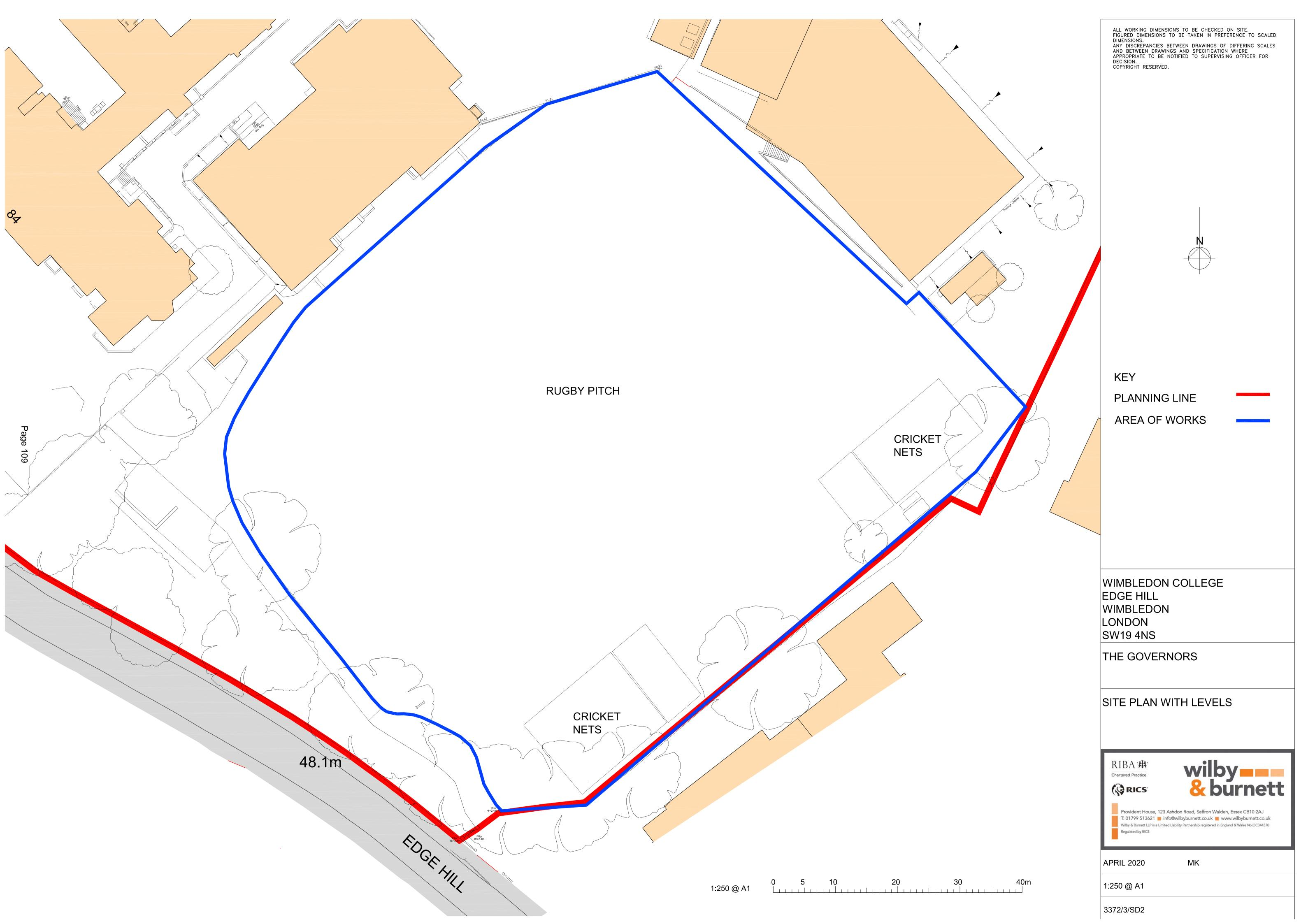


WIMBLEDON COLLEGE LOCATION PLAN **NEW 3G PITCH**



010





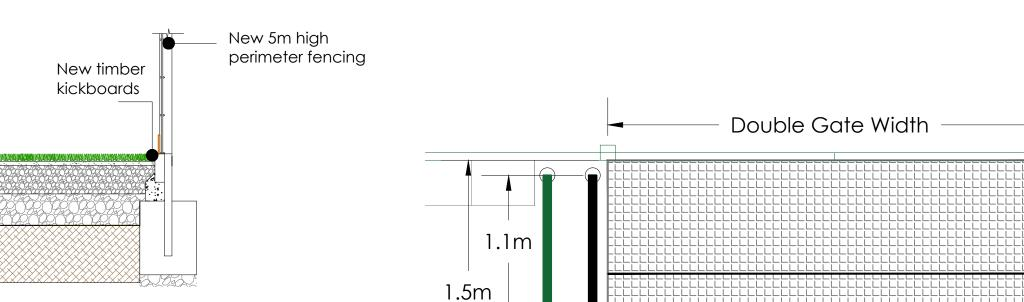


design team.

It is the contractors responsibility to check

design levels and sizes for compliance. Any

discrepancies or errors to be identified to the



- New 3G Artificial turf (FIFA Quality & World Rugby Reg 22)

- Shockpad

- Engineered layer, porous asphalt (optional)

- New sub-base material modified type 1 inc. blinding
- New Bi-axial geo-grid
- Formation Level

50/60mm 20mm

40mm

300mm

Layout shall be in accordance with FIFA Quality Programme (V3.1 amended March 2020) - minimising infill migration into the environment.



03 | STANDARD DETOX AREA SECTION | SCALE: NTS

02 | STANDARD DETOX AREA PLAN | SCALE: 1:25

