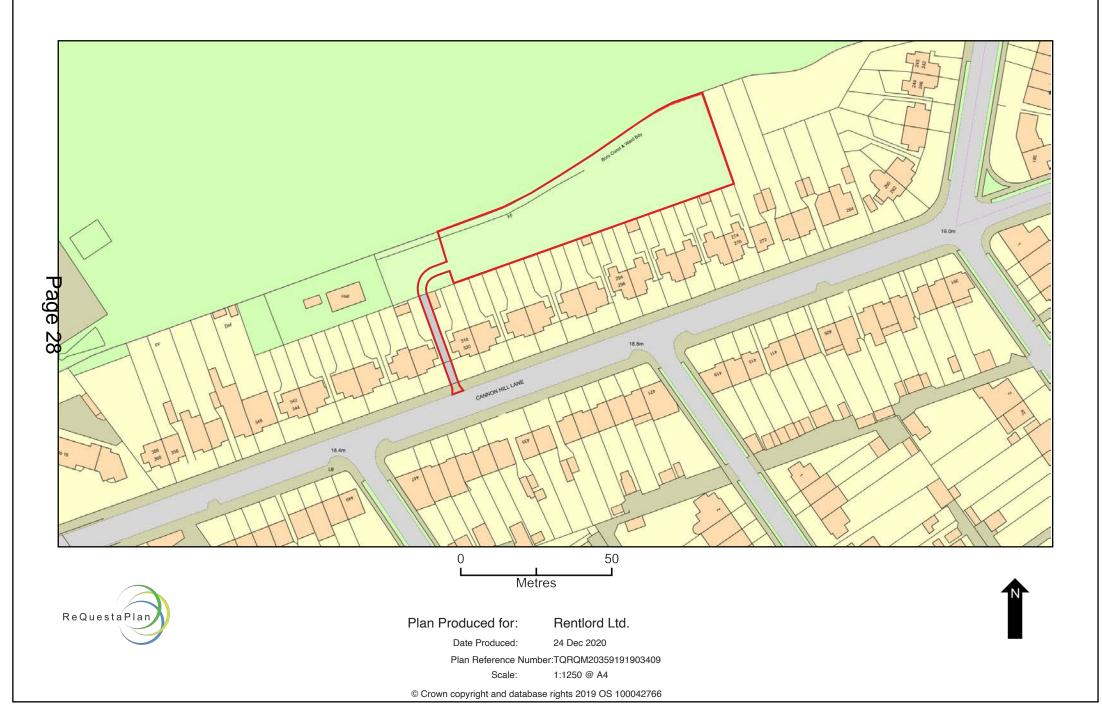
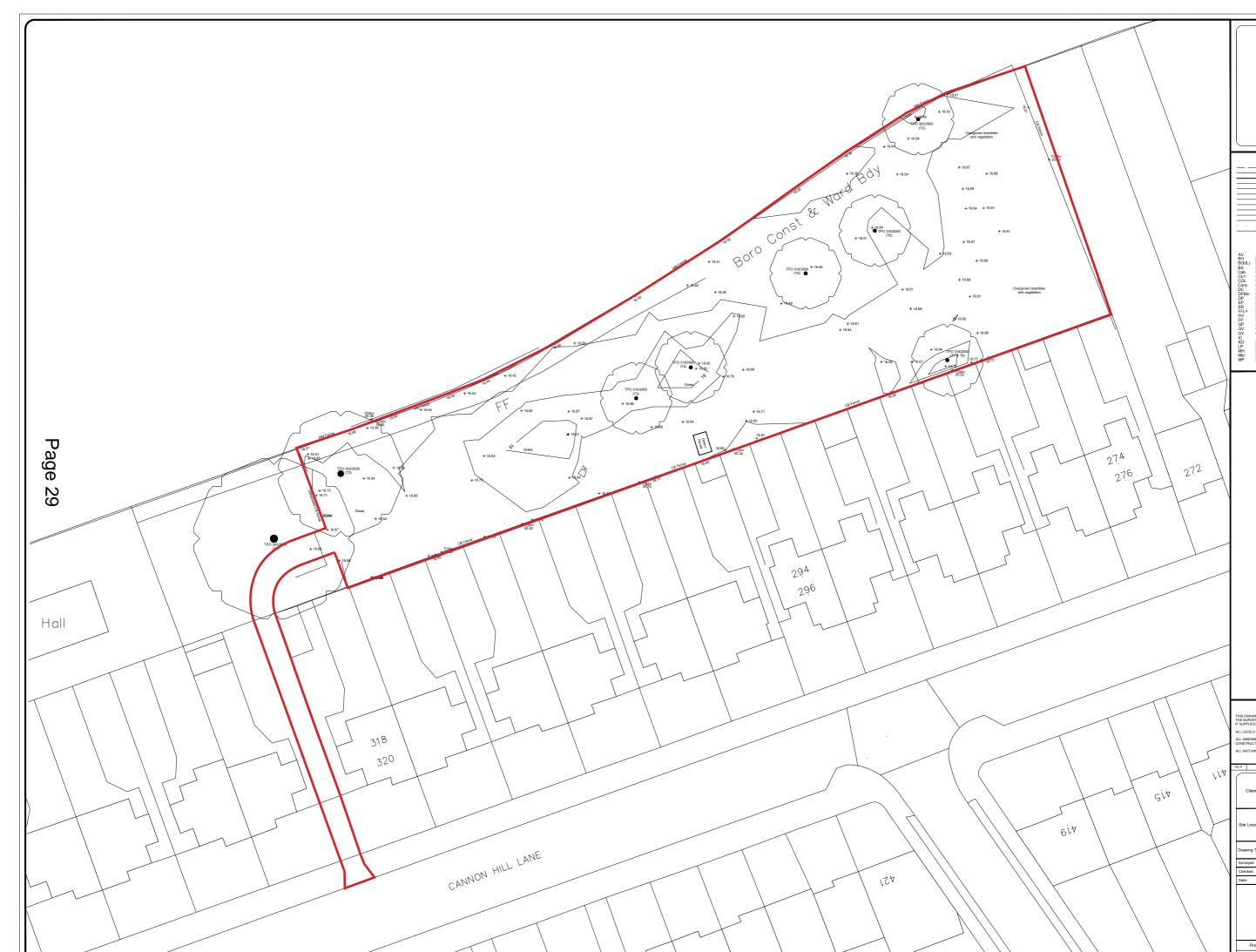
NORTHGATE SE GIS Print Template



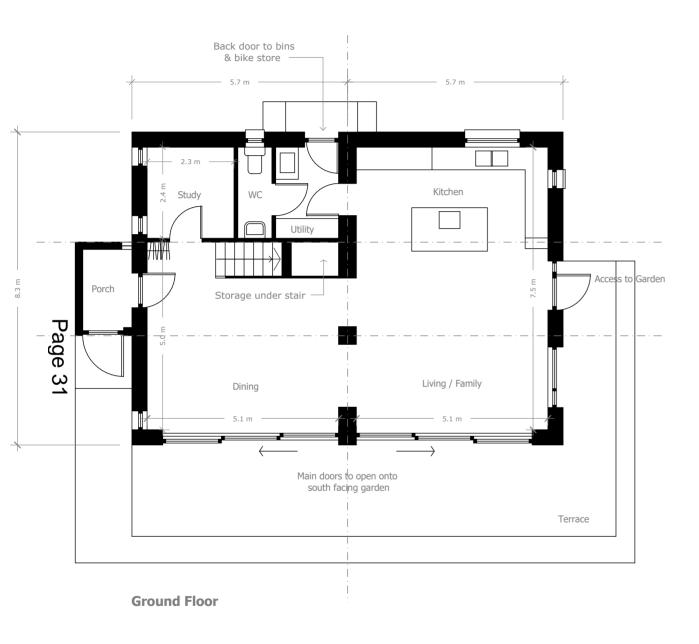
This material has been reproduced from Ordnance Survey digital map data with the permission of the controller of Her Majesty's Stationery Office, © Crown Copyright.

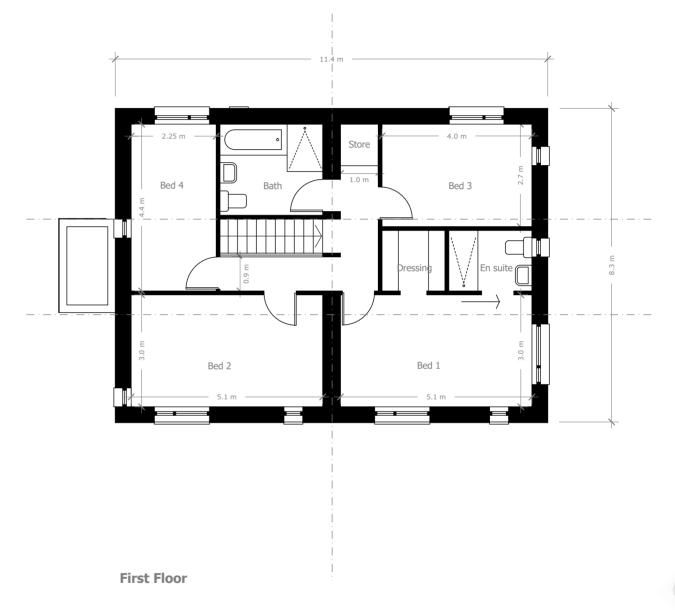
Land to rear of 274-318 Cannon Hill Lane, London













Project

Cannon Hill Lane

Drawing Title
4 Bedroom House Floor Plans



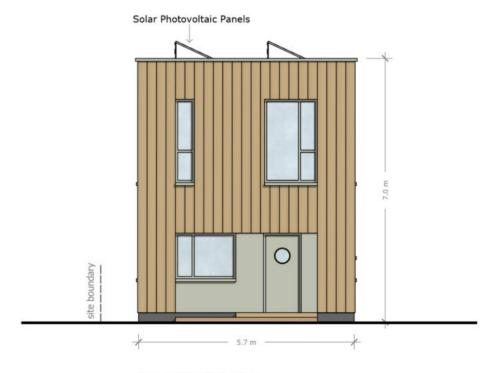






- 8.3 m -

Eastern Elevation



Western Elevation

Southern Elevation





Eastern Elevation





Project Cannon Hill Lane

Drawing Title
4 Bedroom House E


Scale 1:10

Draw 003

Date **08/04/21**

Project No. **19001**

Southern Elevation West



5. Sorbus torminalis Wild Serviceberry

Suggested planting for sustainable

drainage feature

- Caltha palustris Marsh Marigold
 Trollius europaeus Globeflower
- Pilularia globulifera Pillwort
 Veronica beccabunga Brooklime

- 5. Iris pseudacorus Yellow Flag Iris
- 6. Myosotis scorpioides Water Forget-me-

Client: Rentlord Ltd **Project:** Cannon Hill Lane

Drawing Title: Landscape Plan 19001_008 Drawing ref: 1 to 500 at A3 Scale:

09 04 2021 Date:

Copyright: This drawing is the property of Ecomotive Ltd. No disclosure or copy of it may be made without the writte permission of Ecomotive Ltd.



particularly beneficial to Unit 2 Wild Goose Space | 228 Mina Road | Bristol | BS2 9

Denotes plants which are

pollinators



This page is intentionally left blank